

MANAGEMENT'S DISCUSSION AND ANALYSIS

For the three- and nine-month period ended May 31, 2016

INDEX

SCOPE OF MANAGEMENT'S FINANCIAL ANALYSIS	2
CORPORATE PROFILE AND MISSION	2
OVERALL PERFORMANCE	2
EXPLORATION AND EVALUATION ASSETS	4
NUNAVIK REGION	4
JAMES BAY REGION	17
REGIONAL MODELLING AND PROJECT GENERATION	25
PERSPECTIVE	25
SELECTED FINANCIAL INFORMATION	27
RESULTS OF OPERATIONS	27
OTHER INFORMATION	28
CASH FLOWS, LIQUIDITY AND CAPITAL RESOURCES	28
QUARTERLY INFORMATION	29
CONTRACTUAL OBLIGATIONS	30
OFF-BALANCE SHEET ARRANGEMENTS	30
CARRYING AMOUNT OF EXPLORATION AND EVALUATION ("E&E") ASSETS	30
RELATED PARTY TRANSACTIONS	31
SUBSEQUENT EVENT	31
SUMMARY OF SIGNIFICANT ACCOUNTING POLICIES	31
NEW ACCOUNTING STANDARDS OR AMENDMENTS	31
CRITICAL ACCOUNTING POLICIES AND ESTIMATES	31
INFORMATION REGARDING OUTSTANDING SHARES	32
RISK RELATED TO FINANCIAL INSTRUMENTS	32
RISKS AND UNCERTAINTIES	32
OUTLOOK	32
ADDITIONAL INFORMATION AND CONTINUOUS DISCLOSURE	32
CAUTION REGARDING FORWARD-LOOKING INFORMATION	33
CORPORATE INFORMATION	34

SCOPE OF MANAGEMENT'S FINANCIAL ANALYSIS

This report represents a complementary addition to the unaudited condensed interim financial statements by providing additional contextual and prospective information on the financial position and operating performance of Azimut Exploration Inc. ("Azimut" or the "Company") for the nine-month period ended May 31, 2016 ("Q3 2016"). This report should be read in conjunction with the Company's unaudited condensed interim financial statements for the three- and nine-month period ended May 31, 2016 and the annual financial statements for the year ended August 31, 2015, which were prepared in accordance with International Financial Reporting Standards ("IFRS"), as issued by the International Accounting Standards Board ("IASB"). All figures are in Canadian dollars unless otherwise noted.

CORPORATE PROFILE AND MISSION

Azimut is a publicly traded Canadian exploration-stage company that specializes in mineral potential assessment and targeting to discover major ore deposits. Azimut conducts its exploration activities by following two main guiding principles. First, the Company maximizes the probability of discovery by using a cutting-edge targeting methodology that reduces exploration risk. Second, the Company reduces business risk by developing partnerships for projects generated by its targeting methodology.

As at July 15, 2016, Azimut holds thirteen (13) exploration properties comprising 4,116 claims (13 properties and 4,230 claims as at May 31, 2016). The properties were acquired based on the results of the Company's regional-scale assessments of Quebec's mineral potential. Azimut owns a 100% interest in all but four (4) of its properties: Eleonore South for which it holds an interest of 26.57%; Opinaca A and Opinaca B for which it holds interests of 50% each; and Wabamisk for which it holds an interest of 49%. As at July 15, 2016, the Company's properties are as follows (Figure 1):

In the Nunavik region, Northern Quebec:

- 5 polymetallic properties (Rex, Duquet, Rex South, NCG, Qassituq)
- 1 gold property (Nantais)
- 1 uranium property (North Rae)

In the James Bay region:

- 4 gold properties in the Opinaca area (Opinaca A, Opinaca B, Eleonore South and Opinaca D)
- 1 gold property in the Eastmain River area (Wabamisk)
- 1 chromium-platinum group element (PGE) property in the Eastmain River area (Eastmain West)

Jean-Marc Lulin, geologist, president, chief executive officer and director of Azimut Exploration Inc., is a qualified person under NI 43-101, and has reviewed the technical disclosures presented in subsequent sections. All claim totals, surface areas and property descriptions are effective as at July 15, 2016.

OVERALL PERFORMANCE

Summary of activities for the quarter and subsequent activities:

- Azimut and its partners launched a \$2 million exploration program on the Eleonore South Property in the Eleonore mining camp
- Azimut's partner Hecla commenced a \$756,000 gold exploration program on the Opinaca B Property in the Eleonore mining camp

- Azimut refined the highly prospective gold target on the Eleonore South Property in the Eleonore mining camp
- Azimut compared the geochemical footprints between Goldcorp's Eleonore gold mine and the neighbouring Eleonore South Property
- Azimut continues to assess new opportunities that would fit with its business strategy.

Highlights for Q3 2016:

- Azimut proceeded with a \$2.5 million non-brokered private placement.
- Azimut became operator of a \$2 million work program on the Eleonore South Property
- Azimut ended Q3 2016 with a working capital of \$1,075,000 (\$1,447,000 Q3 2015)¹. Management is of the opinion the Company has sufficient funds to pay its ongoing general and administrative expenses and to meet its liabilities, obligations and existing commitments for at least the next twelve (12) months following Q3 2016.
- Azimut received an amount of \$91,000 from Revenu Québec for the 2015 tax credit for resources, and \$47,000 for the 2014 and 2015 mining duty credits.
- Azimut continued to concentrate its efforts on developing new business opportunities related to its country-scale big data approach.
- Azimut continued to focus on preserving its assets, and the Company has taken measures to control its overall expenses.

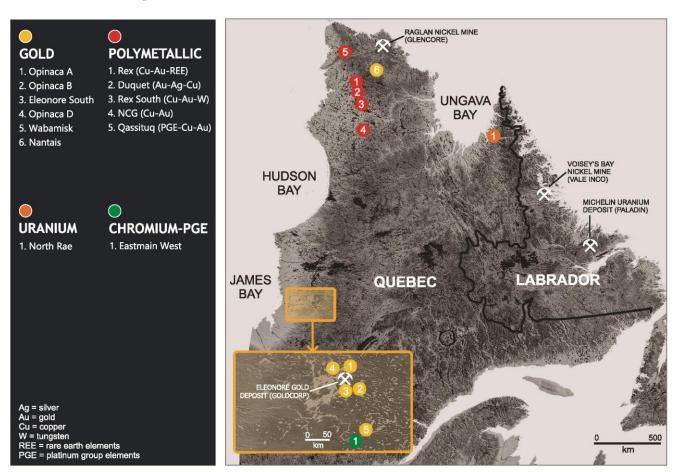


Figure 1: Azimut property location map.

¹ For ease of reading and comparison, dollar amounts in this MD&A are rounded to the nearest thousand for amounts over \$1,000, and to the nearest hundred otherwise, except for equity prices and exercise prices. Refer to the interim financial statements for exact amounts.

EXPLORATION AND EVALUATION ASSETS

In Q3 2016, the Company incurred exploration and evaluation ("E&E") expenditures totalling \$250,000 (\$254,000 – Q3 2015). Most of the work was conducted on the Rex, Rex South and Nantais properties located in the Nunavik region and the Eleonore South Property located in the James Bay region.

The exploration and evaluation assets for Q3 2016 are detailed in the tables on the following pages. All exploration properties are located in the Province of Quebec (see Figure 1).

NUNAVIK REGION

Management believes Nunavik (the region in Northern Quebec above the 55th parallel) has significant potential for large-scale deposits of copper, gold, silver, tungsten, rare earth elements (REE) and uranium. The results of Azimut's 640,000-km² mineral potential assessment generated many quality exploration targets in Nunavik, several of them very large. The types of data used in the targeting process included multi-element lake-bottom sediment geochemistry, geophysics, geology and remote sensing. The Company's current land position comprises six (6) properties covering polymetallic or gold-only projects, and one (1) uranium property.

NUNAVIK - POLYMETALLIC

In 2009, Azimut identified very large and very strong geochemical footprints for copper and REE in Nunavik, Northern Quebec, and began acquiring the most significant targets that same year.

The Rex, Duquet, Rex South and NCG properties (collectively 2,207 claims; 951.5 km²) provide a commanding position over what the Company calls the **Rex Trend** (Figure 2), a strong 300-kilometre-long copper anomaly in lake-bottom sediments coupled with a strong 100-kilometre-long REE anomaly (press releases of March 31 and July 22, 2011). Management considers the Rex Trend to be a new mineral province with the potential to host large-scale deposits, including iron oxide copper-gold ("IOCG") deposits, intrusion-related polymetallic deposits and sediment-hosted gold deposits. The Rex Trend shares similarities with the Carajás Mineral Province in Brazil (press release of April 4, 2012).

Azimut has gained a key exploration edge in the region by virtue of the work conducted by the Company and its partners on the Rex Trend properties: 21,379 line-kilometres of airborne geophysics, 6,226 infill lake-bottom sediment samples, 7,628 prospecting rock samples, and 7,070 metres of standard rotary percussion ("rotary") and reverse circulation ("RC") drilling in 82 holes.

Rex Property (copper-gold-REE)

The wholly-owned 80-kilometre-long polymetallic Rex Property (1,043 claims; 445.2 km²) occupies the northern segment of the 300-kilometre Rex Trend, which is also covered by the Duquet, Rex South and NCG properties (Figure 2). Since announcing the initial copper discovery at Rex (press release of October 13, 2010), Azimut has identified more than 20 other copper or polymetallic (copper-gold-silver-cobalt-tungsten) prospects. Drilling results, supported by prospecting, geological, structural and geochemical data, have confirmed several multi-kilometre IOCG-type targets. Azimut is also investigating the potential for other mineralization types, including diamonds. The main zones and target types are summarized below.

Mineralized zones

The two main zones on the Rex Property, RBL and CM, were discovered during Azimut's initial exploration program in 2010 (Figure 2).

Mining property costs

Exploration costs

Net book value as at Iay 31, 2016 \$
2,143,156
751
518,512
36,526
171,391
2,870,336
-
2,870,336
5,562
1,088
35,875
31,532
18,716
92,773
76,846
76,846
169,619
3,039,955

Mining property costs

Exploration costs

							Cost			refundable for loss and		
	Net book				1	Depreciation	incurred				Impairment	Net book
	value as at	Claims	Geological	Geophys. Ac	dmin. and	of property	during the	Option	Proceeds	tax credit	of E&E	value as at
Exploration properties	August 31, 2014 a	nd permits	surveys	surveys	other &	& equipment	period j	payments	received	for resources	assets	May 31, 2015
	\$	\$	\$	\$	\$	\$	\$	\$	\$	\$	\$	\$
Nunavik												
Rex	4,412,917	1,326	55,251	-	-	7,872	64,449	-	(9,500)	(20,000)	(441,291)	4,006,575
Rex South	453,475	19,574	73,771	-	-	5,844	99,189	-	(23,200)	(26,500)	-	502,964
NCG	71,586	816	33	-	-	3,108	3,957	-	(5,700)	-	(7,159)	62,684
Diana	63,180	-	-	-	-	-	-	-	-	-	(8,543)	54,637
Qassituq	48,078	2,136	16,073	-	-	-	18,209	-	-	(5,800)	-	60,487
Nantais	264,835	1,318	17,183	19,129	20		37,650	-	_	10,053	-	312,538
Total – Polymetallic	5,314,071	25,170	162,311	19,129	20	16,824	223,454	-	(38,400)	(42,247)	(456,993)	4,999,885
North Rae	-	1,183	-	-	-	-	1,183	-	-	-	(1,183)	-
Total – Uranium		1,183		-	-		1,183	-	-		(1,183)	
Total – Nunavik	5,314,071	26,353	162,311	19,129	20	16,824	224,637		(38,400)	(42,247)	(458,176)	4,999,885
James Bay												
Opinaca A	1,690	-	2,860	-	-	-	2,860	-	-	(1,000)	-	3,550
Opinaca B	1,115	-	2,448	-	-	-	2,448	(1,654)	_	(850)	-	1,059
Eleonore South	8,392	-	1,132	-	-	-	1,132	-	_	(400)	-	9,124
Opinaca D	79,555	12,057	1,582	-	-	-	13,639	-	_	(530)	(3,812)	88,852
Wabamisk	18,385	-	330	-	-	-	330	-	_	_	-	18,715
Total – Gold	108,137	12,057	8,352	-	-	-	20,409	(1,654)	-	(2,780)	(3,812)	121,300
Eastmain West	68,256	2,897	5,361	309	_	_	8,567	_	_	(1,800)	_	75,023
Total – Chromium-	00,250	2,077	3,301	307			0,507			(1,000)		75,025
PGE	68,256	2,897	5,361	309	-		8,567	-	_	(1,800)	-	75,023
	177 202	14074	12.712	200			20.07.	(1.65.4)		(4.500)	(2.012)	106 222
Total – James Bay	177,393	14,954	13,713	309	-		28,976	(1,654)	-	(4,580)	(3,812)	196,323
Total – Exploration												
properties	5,491,464	41,307	176,024	19,438	20	16,824	253,613	(1,654)	(38,400)	(46,827)	(461,988)	5,196,208

Credit on duties

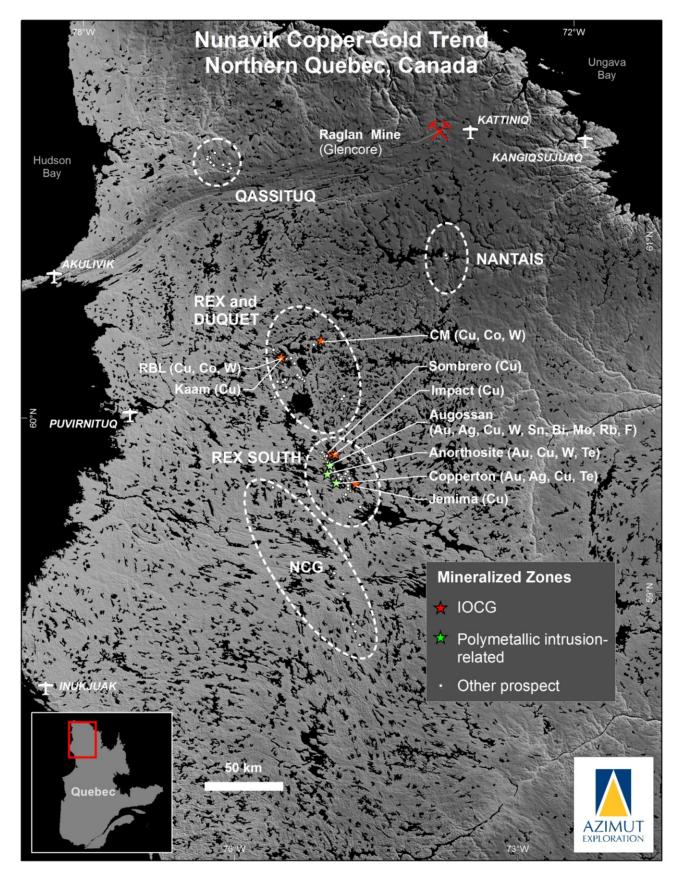


Figure 2: Map showing the main deposit types and prospects for Azimut's holdings in Nunavik, Northern Quebec. The Rex, Duquet, Rex South and NCG properties are positioned along the 300-kilometre Rex Trend.

The **RBL Zone** (Figure 3) is at least 3 kilometres long by 50 to 200 metres wide, with a maximum grade to date of 11.3% Cu (grab sample). The preliminary 2011 drilling program (1,764 m in 23 short holes: 21 rotary, 2 RC) yielded the following best grades: 0.34% Cu over 4.58 metres, 0.13% Cu over 9.14 metres, 0.14% Cu over 13.72 metres, 0.64% Cu over 1.52 metres and 0.17% Cu over 6.10 metres (press release of February 9, 2012). An envelope of mineralization and alteration is recognizable over the entire zone, and the drilling program revealed that copper values are frequently associated with anomalous values of cobalt and tungsten in a wide (up to 200 m) envelope containing anomalous barium, manganese, phosphorus and iron.

The **CM Zone** measures at least 2.5 kilometres long by 50 to 100 metres wide with a maximum grade to date of 4.3% Cu (grab sample; press release of October 13, 2010). An envelope of mineralization and alteration is recognizable over the entire zone at surface, and the 2011 drilling program (408 m in 6 short holes: 5 rotary, 1 RC) revealed a strong alteration system 150 metres wide, containing anomalous copper, cobalt, tungsten, molybdenum, barium, manganese, phosphorous and iron values (press release of February 9, 2012).

The mineralization of both zones is present as breccias hosted by migmatitic gneisses. The breccias contain chalcopyrite, bornite and pyrite (± covellite) and networks of magnetite and/or hematite with or without quartz veins/veinlets. Alteration is dominated by strong potassic alteration and pervasive silicification locally accompanied by albite, chlorite and epidote. Anomalous values in gold (up to 0.16 g/t Au at RBL), silver (up to 5.0 g/t Ag at RBL and up to 9.0 g/t Ag at CM) and cobalt (up to 1,130 ppm Co) were announced for surface grab samples collected during the 2010 program (press release of October 13, 2010).

The geological context of the RBL and CM zones (large alteration and breccia systems spatially associated with regional-scale structures) suggest significant depth to the systems, and both zones show excellent potential for extensions based on their strong magnetic signatures and geochemical footprints in lake-bottom sediments. Azimut considers them to be significant IOCG-type targets. Furthermore, the two zones, spaced 27 kilometres apart, demonstrate the regional scale of mineralization on the Rex Property.

A number of other prospects on the Rex Property, several of them kilometre-scale, have also yielded significant grades for copper (up to 4.4% Cu), gold (up to 16.2 g/t Au and 580.0 g/t Au), silver (up to 196.0 g/t Ag), tungsten (up to 0.87% W), molybdenum (up to 0.65% Mo), rhenium (up to 0.91 g/t Re) and bismuth (up to 285 ppm Bi) (press releases of February 9, 2012 and October 12, 2010). In addition, results in the southern part of Rex revealed a 4-kilometre trend defined by anomalous barium values (up to 11.95% Ba) within a strong, 13-kilometre copper-molybdenum-cobalt-REE-manganese footprint in lake-bottom sediments. This area represents a top-priority IOCG target.

Mineral potential assessment

Azimut's management is of the opinion that the Rex Property has the potential to become an important metal district in Northern Quebec. Field work and analytical results to date validate Azimut's assessment of the Rex Property as highly prospective for IOCG-type deposits. The IOCG deposit-type encompasses a wide spectrum of ore bodies, often polymetallic and of significant size, which may notably produce iron, copper, gold, uranium, silver, cobalt and REE. The best known IOCG example is Olympic Dam in Western Australia, one of the largest known deposits in the world. Other prospective zones on the Rex Property may be related to deposit types typical of Archean greenstone belts, such as copper-gold mineralization in shear zones and volcanogenic massive sulphides. In addition, the 2010–2011 programs revealed strong exploration potential for diamonds. The ongoing assessment takes into account the results of an infill multi-element lake-bottom sediment program, a detailed aeromagnetic survey, a structural interpretation, and prospecting work on for newly discovered ultramafic intrusive rocks and carbonatite dykes (press release of February 9, 2012). The Rex, Duquet, Rex South and NCG properties cover a deep-seated structural corridor (the "Allemand-Tasiat Zone"), which has been recognized as prospective for diamonds by the Ministry of Energy and Natural Resources of Ouebec.

Exploration work

The 2011 exploration program was part of Azimut's self-funded \$3.9-million combined exploration program for the Rex and NCG properties. The program comprised the following: ground-based geophysical surveys (49.2 line-km of IP and 122.3 km of magnetics) to better define drilling targets on the RBL and CM zones; infill lake-

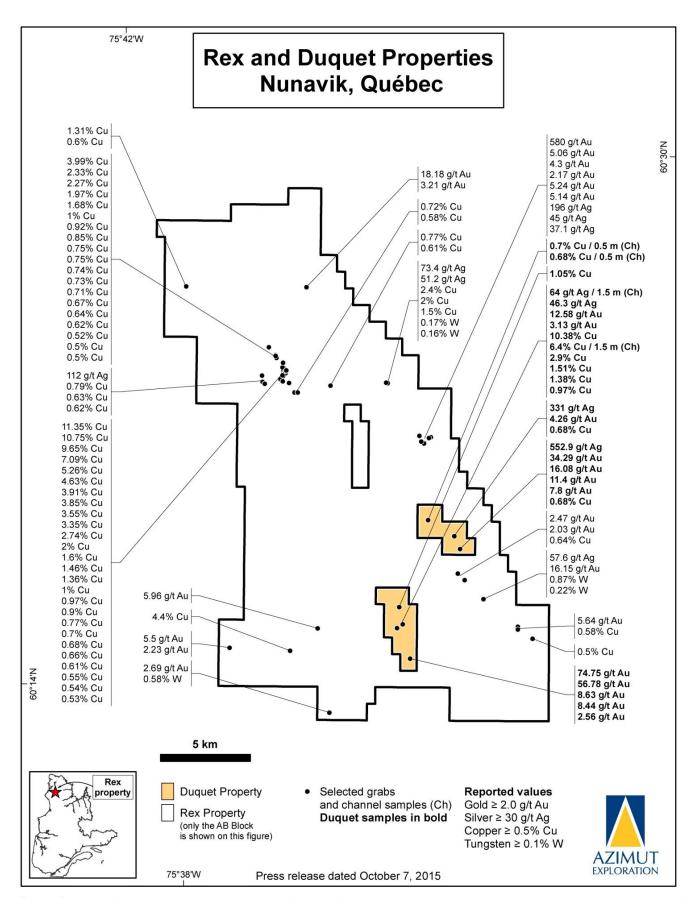


Figure 3: Map of the Rex and Duquet properties showing selected grab and channel sample results. Note that this figure shows only the main claim block on the Rex Property.

bottom sediment sampling (614 samples) to further define targets in the western part of the project; 1,116 grab rock samples from outcrops and boulders during property-wide prospecting; and 2,172 metres of reconnaissance drilling. The drilling program consisted of 29 short holes (2,113 m in 26 rotary holes, and 59 m in 3 RC holes) from which 1,382 drill samples were sent for analysis. Results were published in the press release of February 9, 2012.

In 2012, Azimut's self-funded \$765,000 Nunavik program, which included the Rex Property, was designed to increase the sampling density on known quality mineralized zones, and to perform reconnaissance prospecting on newly defined targets. A total of 175 rock grab samples were collected on the Rex Property.

For Q3 2016, Azimut incurred \$56,000 (\$1,000 - Q3 2015) in claim renewals and \$18,000 (\$63,000 - Q3 2015) in exploration work for technical evaluation and data interpretation. Azimut might pursue its assessment of the Rex project in 2017 on its own if financial conditions are adequate or through partnership.

Duquet Property (gold-silver-copper)

In 2015, Azimut acquired the Duquet Property (Figure 3) from joint owners Osisko Gold Royalties Ltd (through the wholly-owned subsidiary Osisko Exploration James Bay Inc.), Newmont Northern Mining ULC and SOQUEM Inc. (press release of October 7, 2015). All the rights, titles and interests in the Duquet Property were transferred to Azimut in consideration of an aggregate 2.25% net smelter return royalty ("NSR") on the Property, with a 0.75% NSR granted to each of the three previous joint owners.

The Duquet Property (30 claims, 12.8 km²; 2 blocks) is entirely positioned within the Rex Property, together forming the northern segment of the Rex Trend. The Duquet Property hosts significant gold and copper mineralization, including the following historical grab and channel results:

- Gold: 74.75 g/t Au, 56.78 g/t Au, 34.29 g/t Au, 16.08 g/t Au, 12.58 g/t Au and 11.4 g/t Au (grabs)
- Silver: 552.9 g/t Ag and 331 g/t Ag (grabs), and 64 g/t Ag over 1.5 metre (channel)
- Copper: 10.38% Cu, 2.9% Cu and 1.51% Cu (grabs), and 6.4% Cu over 1.5 metre (channel)

The Duquet Property adds excellent prospects on strike with known major targets on the Rex Property, and provides a more complete coverage of the strong regional-scale lake-bottom sediment copper and REE anomaly that is the target of the Rex Property.

Rex South Property (copper-gold-tungsten)

The wholly-owned polymetallic Rex South Property (1,125 claims, 489.4 km²) occupies the middle segment of the 300-kilometre Rex Trend (Figure 2).

Exploration programs

In 2012, Azimut completed a self-financed \$360,000 exploration program in Nunavik that included infill grab sampling on two large zones of the Rex South Property. Results were published in press releases dated September 13, 2012 and October 4, 2012 (see below for details). In 2011, Azimut's former partner Aurizon Mines Ltd operated a jointly designed comprehensive exploration program to follow up on the results of Azimut's 2010 program comprising property-wide airborne geophysics (5,410 line-kilometres), a detailed lake-bottom sediment geochemical survey (765 samples) and prospecting. The 2011 program consisted of ground-based geophysical surveys (53.9 line-kilometres of IP and 149.5 kilometres of magnetics), 257 infill lake-bottom sediment samples, 2,530 prospecting samples, 145.35 metres of channel samples (149 samples from 16 channels) and 4,934 metres of drilling in 53 holes on two zones (4,467 m of rotary and 467 m of RC; total of 3,171 samples). Results were published in press releases dated October 31, 2011 and April 4, 2012 (see below for details).

Mineralized zones

The above work yielded more than 30 new mineralized zones and prospects on Rex South (Figure 4). The most important are discussed below.

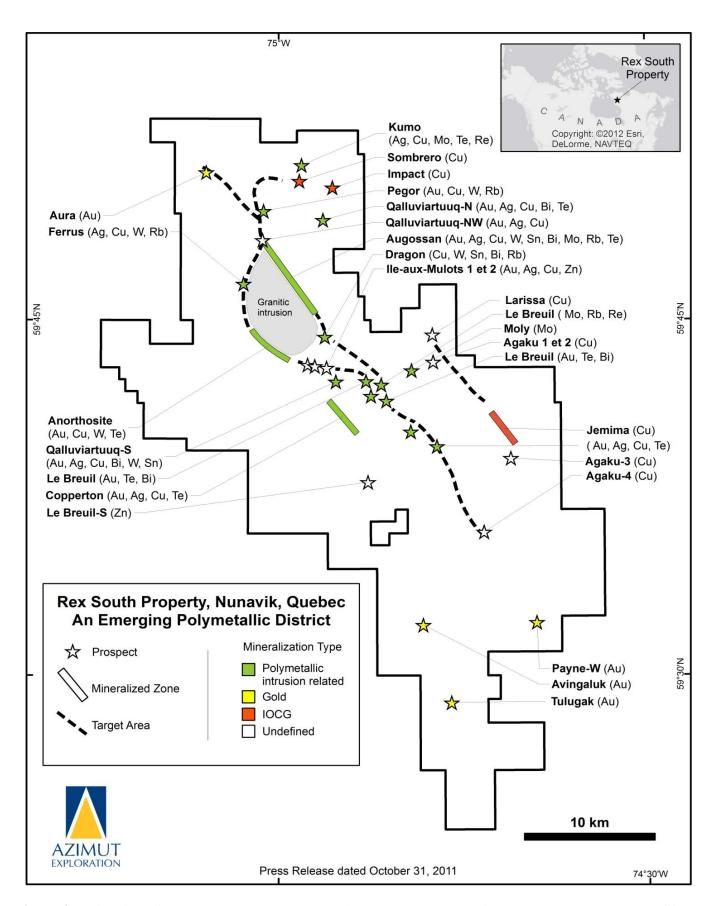


Figure 4: Main mineralized zones on the wholly-owned Rex South polymetallic (Cu-Au-W) property, one of four Azimut properties covering the Rex Trend in Northern Quebec.

The **Augossan Zone** (gold-silver-copper-tungsten-tin) represents the first reported occurrence of significant tungsten grades in the Nunavik region. Other commodities of interest are bismuth, tantalum, beryllium, rubidium, molybdenum, rhenium, tellurium and lithium.

The Augossan Zone represents a large polymetallic envelope at the contact between a fluorite-topaz-bearing granitic intrusion (the **Qalluviartuuq Intrusive Complex**) and volcano-sedimentary rocks. It is 7,000 metres long and 100 to 350 metres wide, as defined by drilling, channelling and prospecting data. It remains open in all directions, notably toward the intrusion.

The best grades among 78 grab samples collected in 2012, mostly from outcrops, are as follows:

Copper (%)	Tungsten (%)	Gold (g/t)	Silver (g/t)	Sample #
0.84	1.03	-	31.4	L253840
1.71	0.02	1.3	17.9	L253842
1.27	0.18	-	45.1	L253839
0.37	0.21	0.6	62.3	L253836
0.09	1.35	0.4	-	L253803
1.08	0.02	0.6	9.0	L253849

The results for the 788 grab samples collected from this zone from 2010 to 2012 can be summarized as follows:

- Copper: 136 samples returned grades higher than 0.1% Cu, including 25 samples with grades ranging from 0.5% to 2.56% Cu
- Tungsten: 71 samples returned grades higher than 0.05% W, including 49 samples with grades ranging from 0.1% to 4.62% W
- Gold: 141 samples returned grades higher than 0.1 g/t Au, including 28 samples with grades ranging from 1.0 g/t to 23.3 g/t Au
- Silver: 209 samples returned grades higher than 1.0 g/t Ag, including 49 samples with grades ranging from 10.0 g/t to 90.0 g/t Ag

Channel sampling highlights from 2011 included the following: 13.75 g/t Au, 15.8 g/t Ag and 0.23% Cu over 1.1 metre; 3.15% W over 1 metre; and 0.64% W over 3 metres. Channels were cut at 90 degrees to the apparent orientation of mineralization.

Drilling highlights from 2011 include the following: 0.14% W over 15.24 metres with an interval of 4.20 g/t Ag, 893 ppm Bi, 0.12% W, 0.35% Cu over 7.62 metres; 1.28 g/t Au, 8.41 g/t Ag, 0.12% Cu over 6.1 metres; 1.10 g/t Au, 2.60 g/t Ag over 9.14 metres; 0.56% W, 2.84 g/t Ag, 0.11% Cu over 1.52 metres. True widths of the drilling intervals were estimated to be approximately 75% to 100% of core length.

The gold-copper-tungsten **Anorthosite Zone** was discovered in 2010 several kilometres south of the Augossan Zone. A few reconnaissance holes and prospecting data outlined a preliminary envelope 4 kilometres long by 200 metres wide with Au, Ag, Cu, W and Te mineralization.

The **Copperton Zone**, discovered about 5 kilometres southeast of the Anorthosite Zone, is 3,500 metres long by 20 to 100 metres wide. The zone's characteristic chalcopyrite and pyrite mineralization occurs as disseminations, veinlets and massive sulphide lenses hosted in a variably sheared, steeply dipping feldspathic intrusion, as well as amphibolites and gneissic metasediments. Results from the 2012 infill sampling program revealed consistent copper-gold-silver grades within the known envelope. The best grades among the 218 grab samples are as follows:

Copper (%)	Gold (g/t)	Silver (g/t)	Sample #
7.37	3.86	56.9	L253563
2.17	9.56	31.4	L253585
1.19	1.96	11.5	L253742
0.74	4.62	4.46	L253549

The results for all 273 samples collected from Copperton Zone in 2011 and 2012 can be summarized as follows:

- Copper: 91 samples returned grades higher than 0.1% Cu, including 32 samples ranging from 0.5% to 9.28% Cu
- Gold: 89 samples returned grades higher than 0.1 g/t Au, including 19 samples ranging from 1.0 g/t to 9.56 g/t Au
- Silver: 77 samples returned grades higher than 1.0 g/t Ag, including 14 samples ranging from 10.0 g/t to 82.7 g/t Ag

Several samples returned significant tellurium (up to 38.4 g/t Te) and cobalt values (up to 500 ppm Co).

The **Aura–Pegor Zone**, 2 kilometres long, is characterized by disseminated pyrite and strong alteration, including tourmaline in veinlets or stockworks accompanied by silica and albite. Grab sample assays include 15 samples with grades ranging from 0.5 g/t Au to 11.75 g/t Au. In addition, this zone presents anomalous values in copper (up to 0.37% Cu), tungsten (up to 0.06% W), bismuth (up to 0.14% Bi) and tellurium (up to 34 g/t Te).

The **Jemima Zone** forms a mineralized corridor 2 kilometres long by 30 to 100 metres wide, characterized by disseminated to semi-massive chalcopyrite and bornite associated with hematite-magnetite in veins, veinlets or as breccia cement, accompanied by strong pervasive potassic alteration, silica, chlorite and epidote. Mineralization and associated alteration are related to a brittle structure that clearly crosscuts the Archean gneissic country rocks. Assays for 15 grab samples ranged from 0.5% to 2.86% copper, up to 0.17% molybdenum and up to 0.422 g/t rhenium.

Evidence of large-scale systems and comparison to other mineral provinces

Overall, the Rex South Property demonstrates evidence for two types of district-scale mineralized systems:

- 1. A system mainly emplaced around the ovoid-shaped, fluorite-topaz-bearing Qalluviartuuq Intrusive Complex measuring 15 kilometres by 5 kilometres. This includes the Augossan, Anorthosite and Copperton zones, and the Pegor, Ferrus, Dragon and Le Breuil prospects. Considerable additional exploration potential exists along the 30-kilometre contact between the intrusion and the volcanosedimentary host rocks, as well as within the intrusion itself. This 30-kilometre prospective trend is marked by a linear magnetic anomaly around the intrusion. The Aura-Pegor and Le Breuil zones, both characterized by abundant tourmaline and lesser fluorite, may represent a less eroded part of the system (possible roof zones) along the NW and SE extensions of the Augossan trend.
- 2. IOCG mineralization associated with brittle structures and characterized by copper-dominant values accompanied by hematite and pervasive potassic alteration, represented by the Jemima Zone and the Sombrero and Impact prospects. The Larissa, Agaku-1, Agaku-2, Agaku-4 prospects may also represent IOCG mineralization.

A comparison can be made between the context of the Rex Trend and the world-class Carajás Mineral Province in Brazil. The latter hosts several large IOCG deposits (Sossego, Salobo, Alemao, Gameleira and Cristalino) and intrusion-related Cu-Au-(W-Bi-Sn) and W deposits (Breves, Aguas Claras) associated with anorogenic granite intrusions. The ages for the Carajás IOCG deposits range from Archean (2.77 Ga) to Paleoproterozoic (1.73 Ga), and the intrusion-related Breves deposit is Paleoproterozoic (1.88 Ga). The Breves deposit (50 Mt @ 1.22% Cu, 0.75 g/t Au, 2.4 g/t Ag, 0.12% W, 70 ppm Sn, 175 ppm Mo, and 75 ppm Bi) has a number of features in common with the Qalluviartuuq mineralized system at Rex South, particularly the presence of fluorite, tourmaline, chalcopyrite, pyrite, arsenopyrite, wolframite, cassiterite, bismuthinite and native bismuth.

For Q3 2016, Azimut incurred \$65,000 in claim renewals (\$20,000 – Q3 2015) and \$23,000 (\$79,000 – Q3 2015) in exploration work for technical evaluation and data interpretation. The assessment of the project requires follow-up airborne geophysics, prospecting, drilling on previous drill intersections and new targets, with particular focus on the Copperton, Augossan and Jemima zones. Azimut might pursue its assessment of the Rex South Property in 2017 on its own if financial conditions are adequate or through partnership.

NCG Property (copper-gold)

The NCG Property (19 claims; 8.4 km²) forms the southern end of the Rex Trend. Several attractive targets with comparable footprints to mineralized zones on Rex and Rex South were the focus of an intense field reconnaissance program in 2011 and a smaller program in 2012. The property-wide 2011 program produced 2,584 infill lake-bottom sediment samples and 746 rock grab samples, mostly from outcrops or slightly displaced boulders (press release of May 8, 2012). The most notable prospecting results were for gold (63 samples returned grades higher than 0.1 g/t Au, including 21 samples ranging from 1.0 g/t to 26.1 g/t Au), silver (36 samples returned 1.0 g/t to 33.8 g/t Ag) and copper (21 samples returned 0.1% to 0.66% Cu). Elevated values for tungsten (up to 0.77% W), molybdenum (up to 0.68% Mo) and rhenium (up to 0.27 g/t Re) were also obtained. Azimut's self-funded \$360,000 program in 2012 was designed to increase the sampling density on already known quality mineralized zones and to perform reconnaissance prospecting on newly defined targets.

For Q3 2016, Azimut did not incur any amount for claim renewals (\$1,000 - Q3 2015) or exploration work (\$3,000 - Q3 2015). The claims are still in good standing as at July 15, 2016, but the NCG Property was fully impaired because Azimut elected to no longer pursue its assessment of the project due to the difficult commodity markets and the absence of a partner to option the property.

Qassituq Property

In 2012, Azimut acquired the copper-gold Qassituq Property in Northern Nunavik based on the Company's systematic data processing of the region (press release of January 17, 2013). The wholly-owned property (118 claims, 48.6 km²) lies to the north of the Cape Smith Belt at a distance of 85 kilometres from Salluit, an Inuit village on the Arctic Ocean, and 145 kilometres west of Glencore's world-class Raglan nickel mine (see Figure 2).

The Qassituq Property displays very strong lake-bottom sediment anomalies, most notably arsenic and/or copper. It contains several historical mineralized prospects with grab sample grades up to 4.13% Cu and 2.94 g/t Au. Qassituq also displays a strong potential for platinum group elements (PGE) related to its ultramafic lithologies. A historical diamond drill hole intersected 0.75 g/t Pd, 0.29 g/t Pt and 0.18 g/t Au over 15 metres (hole H-8-97).

For Q3 2016, Azimut incurred 6000 (2000 - Q3 2015) in claim renewals and 2000 (16000 - Q3 2015) in exploration work for technical evaluation and data interpretation. Azimut might pursue its assessment of the Qassituq Property in 2017 on its own if financial conditions are adequate, or through partnership.

NUNAVIK - GOLD

Nantais Property

The wholly-owned Nantais gold property (383 claims; 160.5 km²) lies about 80 kilometres south of Glencore's Raglan nickel mine and 115 kilometres southwest of the Inuit village of Kangiqsujuaq (see Figure 2). Azimut conducted prospecting programs in 2011 and 2012, yielding 152 grab samples and the discovery of two new gold prospects: 16.7 g/t Au from an outcrop sample and 26.1 g/t Au from a near-source boulder (press release of April 19, 2012; Figure 5). To date, mineralization has been recognized along a 3-kilometre prospective trend, open in all directions, which includes three historical prospects. Mineralization is hosted within a steeply dipping north-trending unit of mafic and felsic volcanic rocks belonging to the Nantais Complex of the Minto Block, a geological division of the Archean Superior Province. The results and geological context indicate an excellent potential for gold-rich polymetallic volcanogenic massive sulphide deposits.

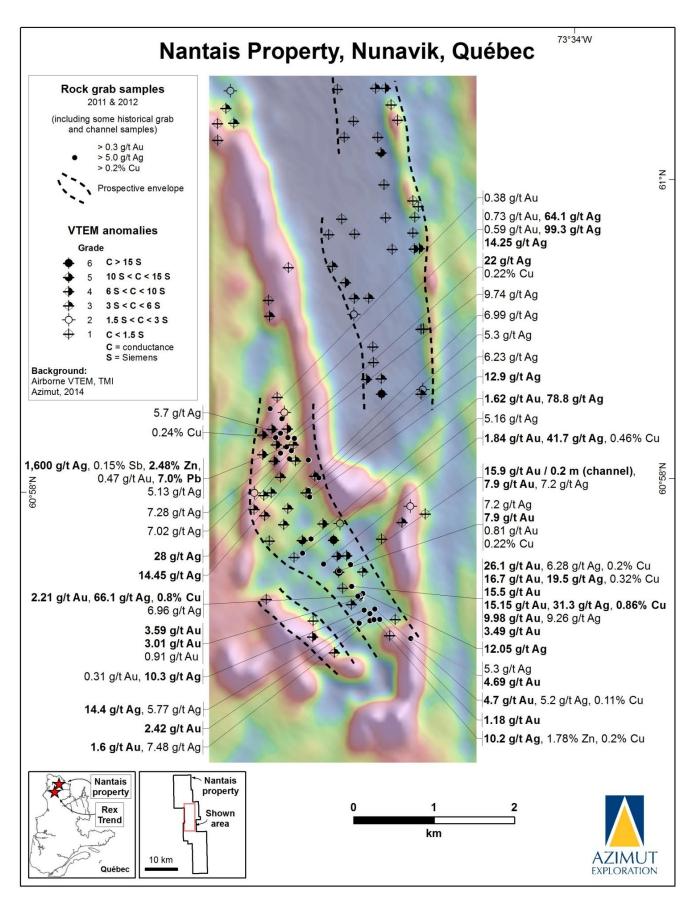


Figure 5: Map of the main mineralized zones (Au, Ag, Cu-Zn) on the Nantais Property in Nunavik, Northern Quebec.

The best results are as follows (press release of September 18, 2012):

Gold (g/t)	Silver (g/t)	Copper (%)	Sample #
15.15	31.30	0.86	J351726
15.50	4.53	0.10	J351722
9.98	9.26	0.06	J351723
2.21	66.10	0.80	J351728
1.83	41.50	0.45	J351717

Many samples also returned anomalous zinc (up to 2.26% Zn) and lead values (up to 1.29% Pb). The results for all 152 samples collected from the Nantais Property in 2011 and 2012 can be summarized as follows:

- Gold: 31 samples returned grades higher than 0.1 g/t Au, including 14 samples ranging from 1.0 g/t to 26.10 g/t Au
- Silver: 93 samples returned grades higher than 1.0 g/t Ag, including 15 samples ranging from 10.0 g/t to 99.30 g/t Ag
- Copper: 17 samples returned grades from 0.1% to 0.86% Cu

In 2014, Azimut continued to assess the potential of the Nantais Property through a helicopter-borne VTEM-Plus time-domain electromagnetic survey and high-resolution magnetic survey covering 998 line-kilometres at a spacing of 200 metres. The objective was to advance the project to the drilling stage by delineating high-quality conductors superimposed on or along strike with known mineralized prospects and structures. Electromagnetic anomalies with a cumulative length of 18.4 kilometres have been identified on 23 distinct conductors. These include a number of conductors forming an envelope 1.2 kilometres long by up to 900 metres wide, coincident with a mineralized corridor 3 kilometres long and up to 200 metres wide, which was previously outlined by Azimut (press releases of August 27 and September 29, 2014).

For Q3 2016, Azimut incurred \$15,000 (\$1,000 - Q3 2015) in claim renewals and \$9,000 (\$37,000 - Q3 2015) in exploration work for technical evaluation and data interpretation. Azimut might pursue its assessment of the Nantais Property in 2017 on its own if financial conditions are adequate, or through partnership.

NUNAVIK - URANIUM

North Rae Property

Azimut considers Nunavik to be highly prospective for large-tonnage uranium deposits related to intrusive rocks in high-grade metamorphic environments. Azimut's uranium property in Nunavik, the North Rae Property (14 claims, 6.3 km²) lies in a part of the eastern Ungava Bay region that management considers to be a new uranium province in Canada. The major uranium company AREVA also has a land position in the same area.

The North Rae Property is located about 20 kilometres from the coastal town of Kangiqsualujjuaq and 160 kilometres northeast of the town of Kuujjuaq. It covers uranium targets along the contact between the Proterozoic metasedimentary rocks of the Lake Harbour Group and the Archean granitized basement. The potential of the North Rae Property is based on its geochemical signature, the association with anatectic granites and the spatial relationship with deep-seated structures. On the nearby Cage Property, AREVA drilled more than 10,000 metres in 2009 and reported 14 mineralized zones with grades up to 9.34% U₃O₈, mostly hosted in metasedimentary rocks of the Lake Harbour Group, which it called "an important uranium-thorium province" in a report filed in 2007.

The exploration model is a large-tonnage, disseminated uranium deposit hosted by an intrusion and its country rocks. A well-known example of this type is Rössing in Namibia, one of the world's largest uranium mines. Proximal secondary concentrations along late syn-intrusive to post-intrusive brittle or ductile-brittle faults are also

considered. North Rae shares strong similarities with the footprints of several major uranium sites in Quebec, and with the neighbouring Central Mineral Belt in Labrador, a well-known prospective region for uranium.

From 2006 to 2009, a dozen mineralized zones were discovered at surface on the North Rae Property and in its vicinity (former properties held by Azimut), with a cumulative length of 17 kilometres and grades up to $3.3\%~U_3O_8$. The zones show excellent spatial correlation with uranium anomalies identified by geophysical surveys flown over the North Rae Property and other former adjacent properties. Many targets have yet to be field-tested, and many mineralized zones remain open. No major work has been performed on the North Rae Property since 2009 given the volatility of the uranium market, the major nuclear incident at Fukushima in March 2011, and the current uncertainty regarding the development of uranium projects in Quebec.

The North Rae uranium project benefits from several strategic advantages, notably the potential for a large and shallow resource base amenable to open pit mining, and the short distance to port facilities on the Ungava Bay coast, which are near deep sea water, a permanent airport and other infrastructure.

For Q3 2016, Azimut did not incur any amount for claim renewals (\$1,000 - Q3 2015) or exploration work for technical evaluation and data interpretation (\$Nil - Q3 2015). The North Rae Property was fully impaired because no E&E expenditures were planned due to the uncertainty surrounding the uranium industry in Quebec.

JAMES BAY REGION

The James Bay region was the initial focus of Azimut's mineral potential modelling methodology in 2003 and remains a strategic priority. The Company's current holdings are concentrated in the Opinaca Reservoir (Eleonore Gold Camp) and Eastmain River areas. Azimut owns interests in five (5) gold properties and one (1) property for chromium and platinum group elements.

OPINACA RESERVOIR AREA (ELEONORE CAMP) - GOLD

In 2004, Virginia Mines Inc. discovered the Roberto (Eleonore) gold deposit on the Opinaca Reservoir, 320 kilometres from Matagami or Chibougamau. The project was acquired by Goldcorp Inc. ("Goldcorp") in 2006, and the Eleonore mine poured its first gold bar on October 1, 2014. In 2015, gold production amounted to 268,100 ounces, and a conservative ramp-up schedule in 2016 is expected to lead to gold production of 250,000 to 280,000 ounces. Mine throughput is expected to average 4,900 tonnes per day from four production horizons following the depletion of the pre-production stockpile at the end of 2015 (Goldcorp website).

Goldcorp's 43-101 compliant mineral reserve and resource statement, as of December 31, 2015, announced proven and probable reserves of 28.32 Mt at 5.87 g/t Au for 5.35 Moz of gold, measured and indicated resources of 4.58 Mt at 5.49 g/t Au for 0.81 Moz of gold, and inferred resources of 9.97 Mt at 7.11 g/t Au for 2.28 Moz of gold (Goldcorp website).

Azimut acquired extensive holdings both before and after the 2004 Eleonore discovery based on the targeting results of the Company's regional-scale gold potential modelling of the entire James Bay region. As a result, Azimut gained one of the leading property positions in the area. Several exploration targets on Goldcorp's Eleonore gold mine property are located in close proximity to Azimut's project boundaries, and positive new results have recently been obtained on another adjacent property (see below for details).

Azimut currently holds four gold properties in the Opinaca Reservoir area with comparable geological settings to the Eleonore orebody (Figure 6):

- 1. Opinaca A
 - Agreement with Everton Resources Inc. ("Everton")
 - 297 claims in 1 block for a total surface area of 154.7 km²

2. Opinaca B

- Agreement with Everton Resources Inc. ("Everton") and Hecla Quebec Inc. ("Hecla", formerly Aurizon)
- 248 claims in 2 blocks for a total surface area of 129.7 km²

Opinaca D

- No partnership agreement
- 167 claims in 1 block for a total surface area of 87.1 km²

4. Eleonore South

- Three-party agreement with Eastmain Resources Inc. ("Eastmain Resources") and Goldcorp
- 282 claims in 1 block for a total surface area of 147.6 km²

Opinaca A Property

The Opinaca A Property is adjacent to Goldcorp's Éléonore gold mine property (Figures 6 and 7). In April 2010, Azimut confirmed that its partner Everton had earned its 50% interest on the Opinaca A Property. In September 2010, the Property became subject to a three-way agreement between Azimut, Everton and Hecla covering both the Opinaca A and B properties, but this agreement was later amended on November 14, 2014 to exclude all claims comprising the Opinaca A Property.

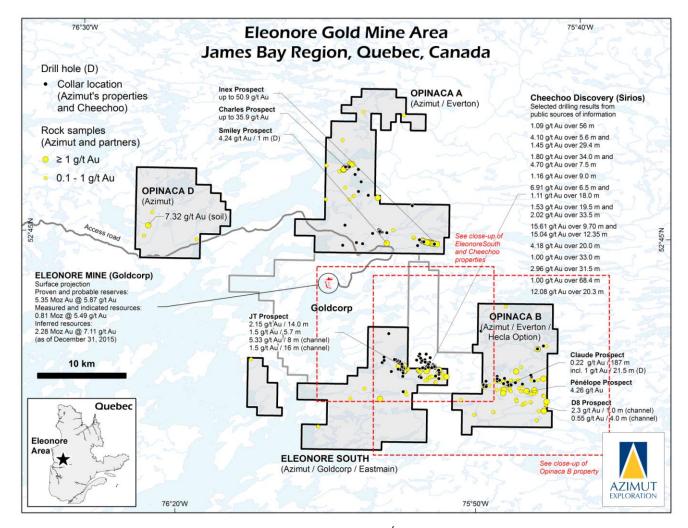


Figure 6: Azimut's gold properties in the vicinity of Goldcorp's Éléonore gold mine in the Opinaca Reservoir area of the James Bay region, Central Québec.

In 2014, Hecla funded and operated an \$850,000 exploration program on the Opinaca A Property according to the terms of the original three-way option agreement. The program included 2,316.9 metres in nine (9) diamond drill holes on Opinaca A, as well as work on the Opinaca A and B properties consisting of prospecting (521 grab samples), channelling (202 samples) and till sampling (309 samples) (press release of March 19, 2015).

The 2014 diamond drilling program focused on the **Smiley Prospect**, which lies 8 kilometres northeast of the Eleonore mine. This prospect is associated with an E-W trending deformation corridor at its intersection with other subsidiary structures. The drilling program was designed to test a strong gold anomaly in till associated with a gold-arsenic anomaly in soil. In 2008, drilling by Everton had yielded positive results at the Smiley Prospect, including 4.2 g/t Au over 1 metre and 0.4 g/t Au over 1 metre. The target remains unexplained to date, although locally intense alteration was observed in greywackes and paragneiss.

The 2014 prospecting and till surveys improved target definition in the **Charles Prospect** area, and the prospect was extended with grades up to 2.57 g/t Au. Previous results yielded up to 35.9 g/t Au from grab samples.

Azimut will conduct a \$20,000 follow-up till sampling program in summer 2016.

Opinaca B Property

The Opinaca B Property lies 8 kilometres east of Goldcorp's Éléonore Property boundary and is adjacent to the Cheechoo gold project held by Sirios Resources Inc. (Figures 6 and 7).

In April 2010, Azimut confirmed that its partner Everton had earned its 50% interest on the Opinaca B Property. In September 2010, the Opinaca A and B properties became subject to a three-way agreement between Azimut, Everton and Hecla whereby Hecla has the option to acquire a 50% interest in each of the two properties by making cumulative cash payments of \$580,000 and incurring a total of \$6.0 million in exploration work over four (4) years. Hecla may earn an additional interest of 10%, for a total interest of 60%, by making cumulative cash payments of \$300,000 and incurring at least \$3 million in exploration expenditures over three (3) years from the election date, and by delivering an independent pre-feasibility study on or before the fourth anniversary. The Company will receive cash payments of \$290,000 on the first option and \$150,000 on the second option, and its resulting interest will be 20%. In addition, in the event that mineral resources of at least 2 million ounces of gold at an average grade of at least 6 g/t Au are discovered before the end of the eighth year of the initial option agreement, Hecla shall make a payment of \$1.5 million in Hecla common shares, subject to regulatory approval. The Company will receive 50% of these issued shares.

On November 15, 2013, an amendment was made to extend the work schedule by two (2) additional years.

On November 14, 2014, a second amendment was made to exclude all claims comprising the Opinaca A Property from the agreement. All other terms remain unchanged.

On November 25, 2015, the Company announced that Hecla had renewed its option to acquire up to a 60% interest in the Opinaca B Property.

Recently released results for the adjacent Cheechoo Property (Figure 8), including 15.61 g/t Au over 9.70 metres, 15.04 g/t Au over 12.35 metres in hole 15-20 and 12.08 g/t Au over 20.30 metres in hole 16-52 (Sirios Resources press release of March 29, 2016), strengthen the discovery potential of the Opinaca B Property.

The recent addition of 42 new claims (22 km²) provides better control on the possible extensions of the exploration targets on the Opinaca B Property.

The results of the 2015 program funded by Hecla (press release of November 25, 2015) outlined a 150- to 200-metre-wide package of IP anomalies in the **D8 Prospect** area carrying anomalous gold values in bedrock (up to 0.11 g/t Au in a trench). The best prospecting result was 3.0 g/t Au from a boulder of chloritized wacke with

quartz-feldspar-tourmaline veinlets. Previously, the 2012 program yielded positive channel sample results including 2.3 g/t Au over 1.0 metre and 0.55 g/t Au over 4.0 metres. The area is also characterized by gold anomalies in soil and till.

The D8 Prospect lies along an east-west structure at the boundary between the Opinaca and La Grande geological subprovinces, and shares geological similarities with the Eleonore gold deposit. The prospect is characterized by a 20-metre-wide sheared and altered sedimentary unit with amphibolite and quartz-tournaline veinlets.

In 2007, drilling by partner Everton on the **Claude Prospect**, in the centre of the Opinaca B Property, yielded 0.22 g/t Au over 187 m, including 1.0 g/t Au over 21.5 m. This prospect coincides with one of the targets to be investigated by the summer 2016 program (see below for details). The **Penelope Prospect**, about 2 kilometres west of the D8 Prospect, yielded 10 bedrock samples with values above 0.1 g/t Au including four with values above 0.5 g/t Au, and a maximum grade of 4.26 g/t Au (press release of November 19, 2012). Mineralization is associated with quartz-tourmaline veins and veinlets. Several kilometres to the north, previous diamond drilling on the **Dominic Prospect** yielded 0.6 g/t Au over 1.2 metres (press release of September 2, 2008). This prospect falls within a wide exploration target defined for the 2016 exploration program.

A Hecla-funded \$756,000 exploration program commenced in June 2016, focusing on three target zones. The program will comprise prospecting, extensive mechanized trenching and the collection of about 2,000 rock samples. This program is supported by the encouraging drilling and till results discussed above.

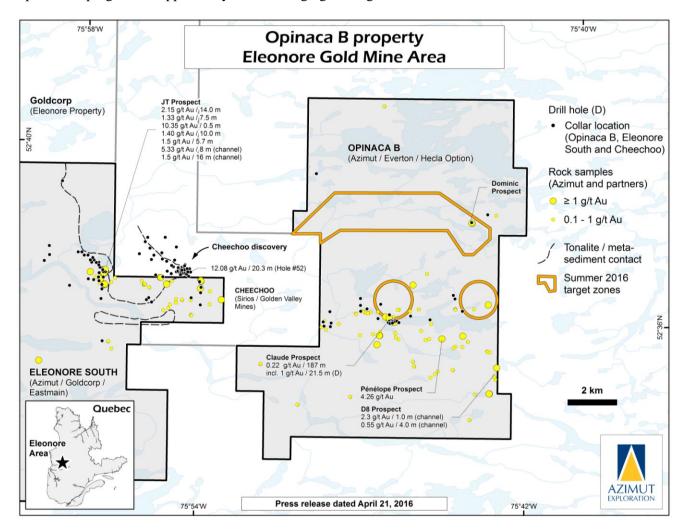


Figure 7: Map showing significant results on the Opinaca B Property and the summer 2016 target zones for the gold exploration program funded and operated by partner Hecla.

As at May 31, 2016, Hecla had made cumulative cash payments of \$580,000 (\$460,000 – Q3 2015) and had carried out a total of \$4.4 million in work expenditures. Azimut has received \$290,000 (\$230,000 – Q3 2015) in cash payments, reflecting its 50% interest in the Opinaca B Property.

Eleonore South Property

The Eleonore South Property is located in a highly prospective part of the Eleonore mining camp, positioned between Goldcorp's Éléonore gold mine property and the Cheechoo Property held by Sirios Resources Inc.

The Eleonore South Property (Figures 6, 7 and 8) is covered by a three-party agreement between Azimut, Les Mines Opinaca Ltée (a wholly-owned subsidiary of Goldcorp) and Eastmain Resources. A part of the property (116 claims; 60.3 km²) is subject to a royalty agreement signed with Goldcorp Inc, Virginia Gold Mines Inc. (now Les Mines Opinaca Inc.) and Virginia Mines Inc. (now Osisko Exploration). Starting in June 2016, Azimut became the operator of the 2016 work program (see details below). Eastmain Resources was the previous operator.

Refinement of highly prospective target area

Recently released results for the adjacent Cheechoo Property (Figure 8) suggest a strike extension of the Cheechoo Discovery onto the Eleonore South Property (Azimut press releases of January 22, March 3 and March 30, 2016). The gold results reported for Cheechoo are as close as 50 metres from the Eleonore South boundary and include the following: 15.61 g/t Au over 9.70 metres and 15.04 g/t Au over 12.35 metres in hole 15-20, and 12.08 g/t Au over 20.30 metres in hole 16-52 (Sirios Resources press release of March 29, 2016).

After re-analyzing public data and conducting a comparative study of the geochemical footprints of the Éléonore gold mine and the Eleonore South Property (press release of March 3, 2016), Azimut was able to refine a highly prospective target area on the Eleonore South Property (press release of March 30, 2016). The roughly 14-km² target area, largely untested by drilling, is principally defined by a major soil geochemistry anomaly comparable in composition, size and intensity to the soil footprint directly superimposed on the Éléonore deposit, as well as a 10.3-kilometre-long tonalite-metasediment contact. The target area appears to be part of a large gold system with considerable exploration potential.

The 2016 work program will comprise the following (press release of June 16, 2016): detailed surface prospecting commencing mid-June to increase the sampling density of seven (7) target areas; 2,500 metres of core drilling starting in August to test geochemical and geological targets; and 2,500 metres of core drilling during a second phase later in the year, as follow-up to the first phase. The targets to be tested are as follows:

- A tonalite-metasediment contact directly on strike with the Cheechoo discovery;
- Strong Au-As soil anomalies over the main tonalite body; and
- Strong Au-As soil anomalies along the contact between an iron formation and a linear tonalite body.

Previous exploration

The last exploration program on the Eleonore South Property dates back to 2013 when successive major exploration programs funded by Azimut's partners (prospecting, geophysics, trenching and drilling) focused on gold mineralization at the **JT Target**, about 3 kilometres to the west, which is characterized by altered, sulphide-bearing metasedimentary rocks comparable to those hosting the Eleonore gold mine. Drilling and trenching on the JT Target defined wide intervals of gold-bearing sedimentary rocks along a 1-kilometre-long corridor and an auriferous halo measuring 1.2 kilometres by 100 metres, comparable in nature to the geochemical halo surrounding the Eleonore orebody. The best channel result was 5.3 g/t Au over 8 metres, and the best diamond drilling results were 1.5 g/t Au over 5.7 metres in 2008, and 1.40 g/t Au over 10.0 metres in 2009.

Relationship between gold-arsenic anomalies in soil and gold mineralization in bedrock

Extensive, consistent and strong coincident gold and arsenic anomalies (higher than 90th percentile) have been outlined in soil (B horizon samples) on the Eleonore South Property (press release of March 30, 2016). In most cases, gold mineralization recognized to date by prospecting, trenching and drilling shows a spatial relationship

with these soil anomalies, as illustrated by the example of the JT Target (see below). The Éléonore gold mine shows a comparable feature.

The humus on the Cheechoo Property (1,555 A-horizon samples over a 7.4-km² area), yielded gold and arsenic anomalies near known gold mineralization. A large arsenic anomaly in humus superimposed over the main area drilled by Sirios, lies some 50 to 500 metres to the north of the Eleonore South Property boundary. This area may have significant extensions onto Eleonore South, as supported by a continuous gold-arsenic soil anomaly (B horizon) and gold-bearing outcrops (including 25.5 g/t Au and 8.2 g/t Au in grab samples).

These examples suggest little to no displacement of the gold-arsenic soil anomalies from their bedrock sources. Consequently, the areas with unexplored strong geochemical anomalies are considered to be top quality targets for potential near-surface discoveries.

Presence of a broad silica and aluminous alteration halo in bedrock

Mapping on the Eleonore South Property and drilling at the JT Target have revealed broad, kilometre-scale alteration zones (press release of March 30, 2016). The main alteration types are silica (pervasive silicification, quartz veinlets, stockwork), aluminous (andalusite, sillimanite), potassic (microcline, biotite) and tourmaline. These areas appear highly prospective for gold mineralization given the Eleonore orebody shows comparable alteration signatures in its immediate vicinity.

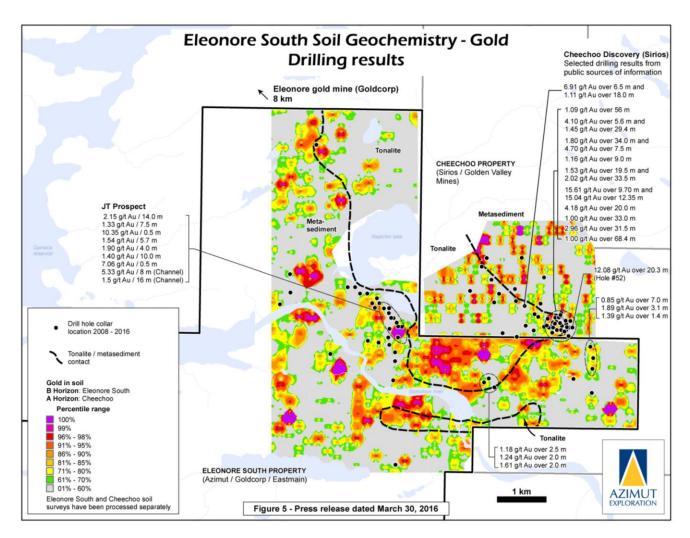


Figure 8: Map showing significant results on Azimut's Eleonore South JV property and the neighbouring Cheechoo Property (Sirios Resources) to the east of Goldcorp's Éléonore gold mine.

Favourable geology

A 10.3-kilometre tonalite-metasediment contact is regarded as highly prospective (press release of March 30, 2016). Gold mineralization occurs at, or close to, the tonalite-metasediment contact at the JT Target, and the same interface appears mineralized over a 2.3-kilometre strike distance at Cheechoo. The southwest extension of this contact strikes onto Eleonore South.

In addition, extensive parts of the tonalite-metasediment contact display strong gold and/or arsenic soil anomalies. The tonalitic body itself shows a strong geochemical footprint between the Cheechoo discovery and the JT Target.

Further south, a smaller east-west linear tonalitic body has a 6.1-kilometre interface with metasedimentary country rocks. Strong gold and/or arsenic anomalies are also roughly coincident with this intrusive body.

Other potential traps

Other features of the Eleonore South Property may have acted as traps for mineralization, such as a kilometre-scale iron formation, folded structures and shear zones, and the shape and dip of the main tonalitic intrusion, all of which require further study (press release of March 30, 2016).

As at May 31, 2016, ownership of the Eleonore South Property was as follows: Azimut 26.57%, Goldcorp 36.71% and Eastmain Resources 36.72%. Azimut is the operator of the \$2 million work program for the next 12-month period ending May 2017. Each of the joint venture participants has elected to contribute its proportionate share of ownership in the work program.

Opinaca D Property

The Opinaca D project is about 8 kilometres northwest of Goldcorp's Éléonore Property (see Figure 6).

Exploration on the Opinaca D Property began in 2005 and has included reconnaissance geological mapping and prospecting over a number of exploration targets defined by VTEM and/or soil geochemistry anomalies. The soil geochemistry surveys confirmed a broad trend of gold, arsenic and antimony anomalies, with respective maximum values of 7.32 g/t Au, 447 ppm As, and 2.3 ppm Sb. The strong gold-arsenic-antimony soil anomalies have not yet been tested by drilling. Several drill targets have been defined on the project.

For Q3 2016, Azimut did not incur any amount in claim renewals (\$12,000 – Q3 2015), but did incur \$3,000 (\$2,000 – Q3 2015) in exploration work for technical evaluation and data interpretation. In 2016, Azimut will conduct an \$80,000 follow-up program consisting of prospecting and till sampling.

EASTMAIN RIVER AREA - GOLD

The Eastmain River area is 290 kilometres north of Chibougamau and about 80 kilometres southeast of the Opinaca Reservoir. The area contains the Eau Claire (Clearwater) gold deposit belonging to Eastmain Resources, which announced a 43-101 compliant estimate of measured and indicated resources of 6.80 Mt at 4.05 g/t Au for 885,000 ounces gold, and inferred resources of 1.1 Mt at 3.12 g/t Au for 110,000 ounces gold (Eastmain Resource technical report of June 2015 filed on SEDAR).

Wabamisk Property

Azimut acquired the Wabamisk Property in 2004 (470 claims; 248.7 km²) based on the results of its regional-scale gold potential modelling of the entire James Bay region. Eight (8) of the claims are subject to a 2.1% NSR payable to Virginia (1.4%) and SOQUEM (0.7%), with a buy-back of 1.05% for \$350,000. The Wabamisk Property is located about 70 kilometres south of Goldcorp's Éléonore gold mine, and has a comparable geological context and geochemical signature.

In 2011, Azimut announced that Goldcorp earned its 51% interest in the Wabamisk Property. Later that year, Goldcorp elected to pursue its second option on the Property, whereby it can earn a 70% interest by funding additional exploration work and completing a bankable feasibility study within ten (10) years.

Recent exploration highlights

In 2015, Goldcorp funded a \$103,000 IP survey program following the 2014 targeting phase that identified altered shear zones warranting additional work. Significant results from the 2014 program (geological mapping and 195 grab samples) included the following: 2.42% Cu, 0.41 g/t Au and 23.6 g/t Ag (grab sample); 1.42% Cu and 7.1 g/t Ag (grab sample); and 1.01% Cu, 0.67 g/t Au and 9.1 g/t Ag (boulder) (press release of March 19, 2015).

Pre-2014 exploration programs

Initial exploration in 2005 identified several major gold target areas that included most of the known historical gold showings. A soil geochemistry survey in 2006 was followed by prospecting, mapping, geophysical (IP) surveying, and soil and rock sampling in 2007–2008. The 2009 program tested several quality gold targets in the eastern half of the Wabamisk Property through soil sampling, prospecting, grab and channel sampling, and an initial diamond drilling program that mainly intersected sulphides or graphite with little or no gold.

In 2010, Goldcorp completed an 8-hole (2,800 m) diamond drilling program that identified two main prospective areas for gold in the western half of the Property. At the **GH Prospect**, the best intercept in six (6) holes yielded 2.3 g/t Au over 4.3 metres within a large envelope defined by an interval of 0.7 g/t Au, 0.39% Sb and 0.20% As over 19 metres. This gold-antimony-arsenic zone is associated with a diorite intrusion and metasedimentary rocks. Mineralization is marked by Sb and As sulphides as disseminations and veinlets accompanied by sericitization and silicification. The area forms a target zone 3.5 kilometres long, outlined by coincident soil (Sb, As) and geophysical (IP) anomalies. The alteration and mineralization footprint indicates a strong exploration potential both along strike and at depth. The second prospective sector, the **Dome-ML Prospect**, is 1.7 kilometres long and yielded several historical high-grade gold values (up to 80.7 g/t Au) in grab samples taken from sheared and altered mafic volcanic units and a dioritic intrusion.

In 2012 and 2013, Goldcorp funded work programs that included a soil geochemistry survey (3,890 samples), prospecting (456 grab samples) and a high-resolution helicopter-borne magnetic survey (3,502 line-km). These programs led to the discovery of a new prospective area in the western part of the Property, where prospecting returned 12.45 g/t Au in a quartz vein grab sample and a soil survey yielded several significant gold anomalies.

EASTMAIN RIVER AREA - CHROMIUM-PGE

Eastmain West Property

The wholly-owned Eastmain West Property (32 claims; 17.0 km²) is located near the Eastmain River, 25 kilometres south of the Clearwater gold deposit belonging to Eastmain Resources and 290 kilometres north of Chibougamau.

Initial programs in 2005–2006 by Azimut's former partner IAMGOLD focused on gold but instead uncovered significant chromium (Cr) and platinum group element (PGE) mineralization. Azimut continued exploring the Eastmain West Property with a new focus on Cr-PGE after IAMGOLD terminated the option agreement in 2007 following a corporate decision to cease regional exploration activities in Quebec.

In 2010, Azimut conducted a self-funded exploration program that resulted in the discovery of high-grade chromium mineralization (up to 39% Cr_2O_3) and PGE values up to 1.9 g/t PGE within a 4-kilometre-long ultramafic intrusive body (press release of May 19, 2011). A total of 50 rock grab samples were collected and a magnetics-VLF survey covered 54 line-kilometres over the main target zones.

Mineralization occurs as two main rock types: (i) an ultramafic facies with grades ranging from 0.1% to 14.7% Cr₂O₃ and PGE values up to 0.14 g/t Pd+Pt (18 samples); and (ii) a chromite-rich facies in dykes or sills with grades ranging from 17.6% to 39.1% Cr₂O₃, and combined PGE values up to 1.9 g/t (21 samples). Samples of

the latter have an average Cr:Fe ratio of 1.24, the highest ratio being 2.20. Two prospects have been identified on the Property, each exhibiting both types of mineralization. The **Sledgehammer Prospect** (up to 36.8% Cr_2O_3) can be traced for 100 metres within a magnetic high measuring 200 metres by 900 metres, whereas the **Dominic Prospect** (up to 39.1% Cr_2O_3) occurs in a magnetic low.

A preliminary mineralogical study shows very coarse chromite grains within a magnesium-rich aluminosilicate matrix. According to the study, a primary grind should be sufficient to easily liberate the chromite from the silicate gangue.

For Q3 2016, Azimut did not incur any amount in claim renewals (\$3,000 – Q3 2015), but did incur \$2,000 (\$6,000 – Q3 2015) in exploration work for technical evaluation and data interpretation. In 2016, Azimut will conduct a \$60,000 follow-up prospecting program.

REGIONAL MODELLING AND PROJECT GENERATION

Azimut continues to pursue its mineral potential modelling of several regions in Quebec with the objective of generating new projects, most notably for gold and copper. Opportunities in other regions and for other commodities are also considered.

PERSPECTIVE

The following table presents the status of the current work programs on Azimut's properties and the planned exploration programs for 2016.

Azimut maintains its conservative business approach by minimizing equity dilution and preserving its cash position, especially in the current context of the mining industry. Azimut's strategy is to focus on developing new partnerships in Quebec in order to safeguard the value added to Azimut's projects. The Company also continues to assess quality exploration opportunities based on its systematic data processing approach.

The Company is maintaining its long-standing exploration focus in the James Bay region, primarily with its gold properties in the Opinaca Reservoir (Eleonore) and Eastmain areas. In addition, the Rex, Duquet, Rex South and NCG properties provide Azimut with a commanding position over the Rex Trend, the 300-kilometre-long mineral belt in Nunavik containing major polymetallic targets.

NUNAVIK REGION					
Property	Status	2016 planned work program			
Rex (copper, gold, silver, REE)	Priority targets identified	Programs may include airborne geophysics, prospecting, and drilling			
Rex South (gold, silver, copper, tungsten)	Priority targets identified	These programs would be performed within the framework of a new partnership			
Nantais (gold, silver, copper, zinc)	Priority targets identified	Program may include prospecting, ground geophysics and drilling These programs would be performed within the framework of a new partnership			
Duquet (gold, silver, copper)	Reassessment in progress	To be determined			
Qassituq (PGE, copper, gold)	Priority targets identified	To be determined			

JAMES BAY REGION					
Property	Status	2016 planned work program			
Opinaca A (gold)	Priority targets identified	Drilling stage Funding 50% – Till sampling program			
Opinaca B (gold)	Priority targets identified	Drilling stage Partner-funded program – Prospecting and mechanized trenching			
Opinaca D (gold)	Targets identified	Prospecting and sampling			
Eleonore South (gold)	Technical assessment underway	Drilling stage Funded program by the three-party JV – Prospecting and drilling			
Wabamisk (gold)	Technical assessment underway	Drilling stage Partner-funded program to be defined			
Eastmain West (chromium, PGE)	Priority targets identified	Prospecting and sampling			

	Three-month p	Three-month period ended May 31,		Nine-month period ended		
	May			31,		
	2016 (\$)	2015 (\$)	2016 (\$)	2015 (\$)		
Expenses						
General and administrative	103,241	198,705	244,211	397,197		
General exploration	27,998	52,444	79,643	82,126		
Impairment of exploration and evaluation assets	-	460,805	-	461,988		
Finance costs, net of interest income	(779)	(2,482)	(10,474)	(8,740)		
	130,460	709,472	313,380	932,571		
Other (gains) and losses	(241,262)	294	(326,043)	(55,677)		
Net (income) loss for the period	(110,802)	709,766	(12,663)	876,894		
Other comprehensive income (loss)	-	2,426	-	(15,220)		
Basic and diluted (earning) loss per share	(0.003)	0.019	(0.000)	0.023		

RESULTS OF OPERATIONS

Q3 2016 COMPARED TO Q3 2015

Azimut reported a net income of \$13,000 for Q3 2016 compared to a net loss of \$877,000 for Q3 2015². The variations are detailed below.

Operating expenses

General and administrative expenses amounted to \$244,000 in Q3 2016 compared to \$397,000 in Q3 2015. The decrease in 2016 is mainly due to the net effect of the following:

- A reduction in salary of \$38,000 due to the following: \$16,000 less in salary payments for an employee who was on sick leave; an agreed reduction in compensation of \$11,000 to management in order to conserve resources for the Company's exploration activities; and \$11,000 worth of additional time allocated to general exploration for the assessment of new opportunities in Québec.
- An increase of \$7,000 in professional expenses for additional work related to new business opportunities.
- A reduction in administrative and office expenses by \$12,000 due to the slowdown in activities.
- A \$9,000 reduction in travel and entertainment expenses due to cost-saving measures.

General exploration expenses were \$80,000 in Q3 2016 compared to \$82,000 in Q3 2015. The decrease in Q3 2016 was due to the net effect of incurred costs of \$178,000 (\$95,000 - Q3 2016) offset by \$98,000 in tax credits (\$13,000 - Q3 2016) to which the Company was entitled by conducting exploration work in the Province of Québec.

² For ease of reading and comparison, dollar amounts in this MD&A are rounded to the nearest thousand for amounts over \$1,000, and to the nearest hundred otherwise, except for equity prices and exercise prices. Refer to the interim financial statements for exact amounts.

Other gains and losses

The Company reported other gains of \$326,000 for Q3 2016 compared to \$56,000 for Q3 2015. The increase in Q3 2016 was primarily due to a \$194,000 net change in the value of investments in Q3 2016. This increase reflects the change in the fair value of the Company's investments in Nemaska Lithium Inc., and the gain realized on a partial sale of investments in Nemaska Lithium Inc. for an amount of \$74,000 (\$Nil in Q3 2015).

Other comprehensive loss for Q3 2016 was \$Nil compared to \$15,000 in Q3 2015. The decrease was due to the fact that the Company elected to early adopt the requirements of IFRS 9 - *Financial Instruments* ("IFRS 9") with a date of initial application of September 1, 2015. The Company's investments were reclassified from "available-for-sale" to "financial assets measured at fair value through profit or loss". Fair value gains and losses on investments are recognized in other gains and losses in the statement of loss and comprehensive loss.

OTHER INFORMATION

	May 31,	August 31,
	2016	2015
Cash and cash equivalents	\$1,071,977	\$1,236,964
Total assets	\$4,586,191	\$4,573,986
Shareholders' equity	\$4,238,045	\$4,225,382
Number of shares outstanding	37,636,996	37,636,996
Number of stock options outstanding	2,670,000	3,140,000
Number of warrants outstanding	583,334	583,334

Since its incorporation, the Company has not declared cash dividends on its outstanding common shares. Any future dividend payment will depend on the Company's financial needs for its exploration programs and its future financial growth, and any other factor that the Board of Directors deems necessary to consider in the circumstances. It is unlikely that any dividends will be paid in the near future.

CASH FLOWS, LIQUIDITY AND CAPITAL RESOURCES

Azimut is currently in the exploration and evaluation stage and has not earned significant revenues.

Financial position

The Company's working capital was \$1,075,000 as at May 31, 2016, compared to \$1,260,000 as at August 31, 2015. Management is of the opinion that the current cash position is sufficient to meet current commitments on a continuous basis for at least the next twelve (12) months. The Company decided to contribute to the work expenditures on the Eleonore South Property and its James Bay properties. To pursue its exploration programs on its properties and its operations beyond May 31, 2017, the Company is in the process of raising additional funds through the issuance of new equity instruments. While it has been successful in doing so in the past, there can be no assurance it will be able to do so in the future or that these sources of funding or initiatives will be available for the Company, or that they will be available on terms that are acceptable to the Company.

As at May 31, 2016, the cash and cash equivalents position was lower than at August 31, 2015. The decrease is mainly due to cash used in operations and E&E assets. Total assets were higher than at August 31, 2015, owing mainly to an increase in the fair value gain on investments. Non-current liabilities consist of asset retirement obligations based on the assumption that if the Company decides to not pursue the exploration of its Rex, Rex South or NCG properties, the estimated necessary disbursements to settle its obligations would be made in 2017.

Operating activities

For Q3 2016, net cash flows used in operating activities totalled \$319,000 compared to \$374,000 for Q3 2015. The Company received a total amount of \$55,000 for the 2015 and additional 2011 tax credits for resources, and the mining duty credit for the years 2013 to 2015 inclusive. Net changes in non-cash working capital were \$9,000 (\$11,000 - Q3 2015) due mainly to the net effect of the decrease in tax credits receivable and accounts payable, explained by a reduced level of exploration activity.

Financing activities

No cash flows were provided from financing activities in Q3 2016 or Q3 2015.

Investing activities

Investing activities consisted mainly of additions to E&E assets. In Q3 2016, net cash flows generated by investing activities totalled \$154,000 (\$47,000 used in Q3 2015). The variation is attributed to the following:

- Proceeds received from the sale of investments amounting to \$115,000 (\$Nil Q3 2015).
- In Q3 2016, the Company received a total of \$203,000 (\$189,000 Q3 2015) for the tax credit for resources and the mining duty credit.
- Additions to E&E assets amounted to \$243,000 (\$335,000 Q3 2015). Significant exploration work was carried out on the polymetallic properties (Rex, Rex South and Nantais) in the Nunavik region, and on the Eleonore South gold property in the James Bay region.

Advanced exploration of the Company's properties, as well as the ongoing identification of early-stage and major exploration targets, are pursuits that require substantial financial resources. The Company is in the process of raising gross proceeds of \$2.5 million through a non-brokered private placement. In the past, the Company has been able to raise financing in privately negotiated equity offerings. There is no assurance that the Company will be successful in raising additional funds in the future.

QUARTERLY INFORMATION

The information presented below details the totals for the last eight quarters for other gains (expenses), net loss, and net loss per share. The information is based on the Company's financial statements prepared in accordance with IFRS.

Quarter ended	Other gains (expenses)	Net earnings (loss)	Net earnings (loss) per share	
	(\$)	(\$)	Basic	Diluted
			(\$)	(\$)
31-05-2016	241,262	*110,802	0.003	0.003
29-02-2016	7,524	** (64,380)	(0.002)	(0.002)
30-11-2015	77,334	***(33,758)	(0.001)	(0.001)
31-08-2015	-	****(2,477,946)	(0.066)	(0.066)
31-05-2015	(294)	*****(709,766)	(0.019)	(0.019)
28-02-2015	(736)	(142,796)	(0.004)	(0.004)
30-11-2014	56,708	***(24,330)	(0.001)	(0.001)
31-08-2014	(8,246)	****(2,205,062)	(0.059)	(0.059)

^{*} Gain on sale of investment and fair value gain on investments

^{**} Due to the tax credit for resources and mining duty credit received.

^{***} Due to the gain on option payments received.

^{****} Due to the impairment of E&E assets.

^{*****} Due to the impairment of E&E assets and to stock-based compensation.

Current quarter

For the three-month period ended May 31, 2016, the Company reported a net income of \$111,000 compared to a net loss of \$710,000 for the three-month period ended May 31, 2015. The change in 2016 was primarily attributable to the net effect of the following:

- General and administrative expenses amounted to \$103,000 in the current quarter of 2016, compared to \$199,000 for the same period in 2015. The decrease is mainly due to no stock-based compensation in 2016 compared to \$98,000 for the same period in 2015.
- General exploration expenses were \$28,000 in the current quarter of 2016, compared to \$52,000 for the same period in 2015. The decrease in 2016 is due to the net effect of incurred costs of \$43,000 (\$63,000 same period 2015) offset by \$15,000 in tax credits (\$11,000 same period 2015) to which the Company was entitled by conducting exploration work in the Province of Québec.
- No impairment charges for exploration and evaluation assets in the current quarter of 2016, compared to \$461,000 for the same period in 2015.

CONTRACTUAL OBLIGATIONS

As at May 31, 2016, the Company's contractual obligation payments are as follows:

	Less than 1	1-3	4-5	After 5
	year \$	years \$	years \$	years \$
Operating leases	40,491	33,742	-	-
Asset retirement obligations	251,480	-	-	-
Total contractual obligations	291,971	33,742	-	-

OFF-BALANCE SHEET ARRANGEMENTS

The Company has no off-balance sheet arrangements.

CARRYING AMOUNT OF EXPLORATION AND EVALUATION ("E&E") ASSETS

At the end of each quarter, management reviews the carrying value of its E&E assets to determine whether any write-offs or write-downs are necessary. Based on an impairment analysis performed in Q3 2016, no impairments were deemed necessary (\$462,000 – Q3 2015). In Q3 2015, the Company's copper-gold-silver-cobalt-REE properties were impaired by \$457,000 given that no E&E expenses were budgeted for the Rex, NCG and Diana properties due to weak market conditions. The Opinaca D gold property was impaired by \$4,000 given that some claims were abandoned or are not expected to be renewed. The North Rae uranium property was fully impaired by \$1,000 following the Company's decision to let the North Rae claims lapse given the uncertainty surrounding the uranium industry in Quebec. The estimation of impairment charges requires judgment on the part of management.

RELATED PARTY TRANSACTIONS

The related parties of the Company include key management and companies owned by the key management team. Key management includes directors, the chief executive officer ("CEO") and the chief financial officer ("CFO"). The compensation paid or payable for key management services consists of salary and stock-based compensation. For the nine-month period ended Q3 2016, salary in the amount of \$192,000 (\$202,000 – Q3 2015) was paid or payable, and there were no share-based payments (\$92,000 – Q3 2015).

An amount of \$35,000 for salary (\$46,000 – Q3 2015) was capitalized to E&E assets.

As at May 31, 2016, accounts payable and accrued liabilities include an amount of \$27,000 owed to key management (\$40,000 at May 31, 2015).

In the event that change of control or termination of employment is for reasons other than gross negligence, the CEO will be entitled to receive an indemnity equal to six (6) months of salary. After more than two (2) years of employment, the indemnity will be increased by one (1) month for every additional year of employment. The CFO will be entitled to receive an indemnity which will be equal to twelve (12) weeks salary, to be increased by one (1) month for every additional year of employment. In both cases, the indemnity is subject to a maximum indemnity period of twelve (12) months. In any event, the indemnity paid must not represent more than 10% of the Company's liquidities at such time.

SUBSEQUENT EVENT

The Company is in the process of raising funds through a non-brokered private placement of 7,812,500 units at a price of \$0.32 per unit for total gross proceeds of \$2,500,000. Each unit will comprise one (1) common share and one half-warrant. Each whole warrant will entitle its holder to subscribe for one common share of the Company at a price of \$0.45 per share over a 24-month period. The placement is subject to acceptance by the TSX Venture Exchange.

SUMMARY OF SIGNIFICANT ACCOUNTING POLICIES

A detailed summary of the Company's significant accounting policies is provided in note 2 of the annual financial statements as at August 31, 2015, and in note 2 of the unaudited condensed interim financial statements for Q3 2016.

NEW ACCOUNTING STANDARDS OR AMENDMENTS

A detailed summary of new accounting standards or amendments is provided in note 3 of the annual financial statements as at August 31, 2015.

CRITICAL ACCOUNTING POLICIES AND ESTIMATES

A detailed summary of the Company's critical accounting policies and estimates is provided in note 4 of the annual financial statements as at August 31, 2015.

INFORMATION REGARDING OUTSTANDING SHARES

The Company can issue an unlimited number of common shares, without par value. As at July 15, 2016, there were 37,636,996 issued and outstanding shares, and no shares were held in escrow. Also as at July 15, 2016, there were 583,334 warrants outstanding with an average exercise price of \$0.45; these warrants are valid until June 20, 2018.

The Company maintains a stock option plan under which a maximum of 3,300,000 stock options may be granted. There was no change in the stock option plan for Q3 2016. The exercise price of the options is set at the closing price of the Company's shares on the TSX Venture Exchange the day before the grant date. The options have a maximum term of ten (10) years following the granting date. The options are granted fully vested, unless otherwise approved by the Board of Directors. As at July 15, 2016, a total of 2,710,000 stock options were outstanding and vested. Their exercise prices range from \$0.19 to \$1.25 and the expiry dates range from April 13, 2019 to June 21, 2026.

RISK RELATED TO FINANCIAL INSTRUMENTS

The Company has exposure to various financial risks, such as credit risk, liquidity risk and market risk, from its use of financial instruments. A detailed summary is provided in note 19 of the annual financial statements as at August 31, 2015.

RISKS AND UNCERTAINTIES

There have been no significant changes in the risk factors and uncertainties that the Company is facing, as described in the Company's annual financial statements and Management's Discussion and Analysis for the fiscal year ended August 31, 2015.

OUTLOOK

In the coming year, the Company will continue its efforts to find new partners for the available properties, and it intends to develop new business opportunities to advance its big data approach in other regional or country-scale settings. Furthermore, based on industry trends and demand, the Company will also continue to pursue its mineral potential modelling of several regions in Quebec with the objective of generating new projects. Financing may be required for this purpose during the current fiscal year.

ADDITIONAL INFORMATION AND CONTINUOUS DISCLOSURE

This Management's Discussion and Analysis report is dated July 15, 2016, and it was approved by the Board of Directors on July 21, 2016. The Company regularly discloses additional information through press releases and its financial statements on the SEDAR website (www.sedar.com).

CAUTION REGARDING FORWARD-LOOKING INFORMATION

This document contains forward-looking statements that reflect the Company's current expectations regarding future events. To the extent that any statements in this document contain information that is not historical, the statements are essentially forward-looking and are often identified by words such as "anticipate", "expect", "estimate", "intend", "project", "plan" and "believe". The forward-looking statements involve risks, uncertainties and other factors that could cause actual results to differ materially from those expressed or implied by such forward-looking statements. There are many factors that could cause such differences, particularly volatility and sensitivity to market metal prices, impact of change in foreign currency exchange rates and interest rates, imprecision in reserve estimates, environmental risks including increased regulatory burdens, unexpected geological conditions, adverse mining conditions, changes in government regulations and policies, including laws and policies, and failure to obtain necessary permits and approvals from government authorities, as well as other development and operating risks. Although the Company believes that the assumptions inherent in the forward-looking statements are reasonable, undue reliance should not be placed on these statements, which only apply as of the date of this document. The Company disclaims any intention or obligation to update or revise any forward-looking statement, whether as a result of new information, future events or otherwise, other than as required to do so by applicable securities laws.

(s) Jean-Marc Lulin	(s) Moniroth Lim
President and CEO	Chief Financial Officer

CORPORATE INFORMATION

Azimut Exploration Inc.

Board of Directors

Jean-Marc Lulin, P.Geo., PhD, Director (Montreal) (1)
Jean-Charles Potvin, MBA, B.Sc., Director (Toronto) (1)
Louis P. Salley, B.A., LL.B., Director (Vancouver)
Jacques Simoneau, Eng., PhD, Director (Montreal) (1)

Management

Jean-Marc Lulin, President and Chief Executive Officer Moniroth Lim, Chief Financial Officer and Corporate Secretary

Legal Counsel

XploraMines S.A. (Montreal)

Auditors

PricewaterhouseCoopers LLP/s.r.l./s.e.n.c.r.l. (Montreal)

Transfer Agent

Canadian Stock Transfer Company Inc. (Montreal)

Listing

TSX Venture Symbol: AZM

Contact Information

Head Office

110, Rue De la Barre

Suite 214

Longueuil, Québec

Canada J4K 1A3

Tel.: 450 646-3015 Fax: 450 646-3045

E-mail: info@azimut-exploration.com

Website

www.azimut-exploration.com

⁽¹⁾ Member of Audit Committee